Hebron, Connecticut

9,512

Current Population

General

ACS, 2015–2019	Hebron	State
Land Area mi ²	37	4,842
Population Density people per mi ²	257	738
Number of Households	3,528	1,370,746
Median Age	45.5	41.0
Median Household Income	\$121,200	\$78,444
Poverty Rate	3%	10%

Economy

Top Industries	tries
----------------	-------

CT Department of Labor, 2019	Employment	Employers	Av. Wages
1 Local Government	561	13	\$46,449
2 Retail Trade	281	16	\$29,046
3 Health Care & Social Assistance	266	26	\$38,674
4 Accommodation & Food Services	180	15	\$14,877
5 Admin. & Support & Waste Mgmt	90	16	\$57,850
All Industries	1,799	224	\$41,748

SOTS Business Registrations

Secretary of the State, June 2021

Total .	Active	e Businesses		740			
New E	Busin	ess Registratio	ns by	Year			
2001	43	2006	48	2011	43	2016	35
2002	56	2007	46	2012	40	2017	54
2003	43	2008	47	2013	31	2018	61
2004	37	2009	38	2014	28	2019	46
2005	55	2010	32	2015	41	2020	50

Key Employers

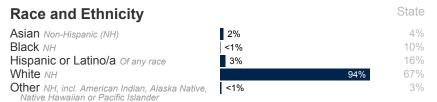
Data from municipalities, 2021

- 1 Gilead Golf Course
- 2 Tallwood Country Club LLC
- 3 Patti Dunne Sch of Gymnastics
- 4 Hebron Board Of Education
- 5 Drake Petroleum Co Inc

Demographics

ACS. 2015-2019

Age Distribution Under 10 894 1.462 13% 10 to 19 865 9% 13% 20 to 29 936 10% 12% 30 to 39 1,241 40 to 49 1,900 15% 50 to 59 12% 60 to 69 756 7% 8% 70 to 79 5% 80 and over





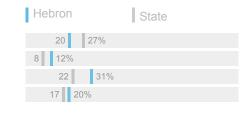
Hebron

\$1,013

\$298,400

Educational Attainment

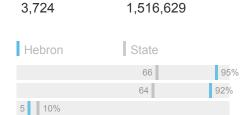
High School Diploma Only Associate Degree Bachelor's Degree Master's Degree or Higher



Housing

Median Home Value Median Rent Housing Units

Owner-Occupied
Detached or Semi-Detached
Vacant



\$275,400

\$1,180

Schools

CT Department of Education, 2020-21

School Districts	Available Grades	Total Enrollment	Pre-K Enrollment	4-Year Grad Rate (2018-19)
Hebron School District	PK-6	636	61	
Regional School District 08	7-12	1,302	0	94%
Statewide	-	513,079	15,300	88%

Smarter Balanced Assessments Met or exceeded expectations, 2018/19 Math ELA Hebron School District 64% 64% Regional School District 08 57% 66% Statewide 48% 56%







Hebron, Connecticut

9,512

Labor Force

Employed Unemployed

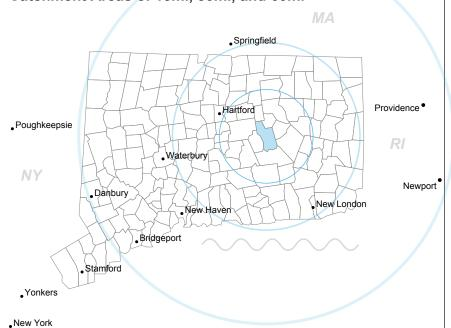
Unemployment Rate Self-Employment Rate* *ACS, 2015–2019 5,160 1,724,621 323 148,010

Hebron

6 8% 10 10%

State

Catchment Areas of 15mi, 30mi, and 60mi



Access

ACS, 2015-2019

Mean Commute Time Pre-Covid
No Access to a Car
No Internet Access

Commute Mode

Public Transport
Walking or Cycling
Driving
Working From Home Pre-Covid

Public Transit

CT*transit* Service
Other Public Bus Operations
Train Service

Hebron

State

31 min 26 min 3 9% 7 12%

2 **| |** 5% 1 **|** 3%

Fiscal Indicators

CT Office of Policy and Management, SFY 2017-18

Municipal Revenue

Total Revenue \$37,073,131

Property Tax Revenue \$28,169,495

per capita \$2,971

per capita, as % of state av. 98%

Intergovernmental Revenue \$7,846,979

Revenue to Expenditure Ratio 102%

Boston•

Municipal Expenditure

 Total Expenditure
 \$36,251,397

 Educational
 \$28,089,532

 Other
 \$8,161,865

Grand List

Equalized Net Grand List \$1,078,827,559

per capita \$113,776

per capita, as % of state av. 74%

Comm./Indust. Share of Net Grand List 3%

Actual Mill Rate 37.00 Equalized Mill Rate 26.11

Municipal Debt

Moody's Rating

Total Indebtness \$11,603,533

per capita \$1,224

per capita, as % of state av. 47%

as percent of expenditures 32%

Annual Debt Service \$1,332,512 as % of expenditures 4%

0

Search AdvanceCT's **SiteFinder**, Connecticut's most comprehensive online database of available commercial properties. ctdata.org/sitefinder

About Town Profiles

The Connecticut Town Profiles are two-page reports of demographic and economic information for each of Connecticut's 169 municipalities. Reports for 2016-2019 are available from profiles.ctdata.org.

Feedback is welcome, and should be directed to info@ctdata.org.

These Profiles can be used free of charge by external organizations, as long as *AdvanceCT* and *CTData Collaborative* are cited. No representation or warranties, expressed or implied, are given regarding the accuracy of this information.





